

Sensor Based Detection & Classification of Actionable & Non-**Actionable Conditions of Roadways**

Aditya Patil¹, Rajhans Sanas², Amit Gawali³, Asst. Prof Kanchan Varpe⁴

^{1,2,3} Student Computer Dept., RMDSSOE, Pune, India ⁴Asst. Professor, Dept. of Computer Engineering, RMDSSOE, Maharashtra, India _____***

Abstract - Now a days smooth & quality road has become a need to improve timely & safe transport service. The approach of this paper is to focus on detecting the status and identifying actionable conditions of roadways based on data collected through a smartphone application. There are very few systems available that analyze roadway quality using accelerometer. This proposed system concentrates on the problem of detecting and classifying condition of roads so as to differentiate between actionable and nonactionable obstacles. The work of this paper finds different sort of information collected by sensors of smartphones under the sensor settings in which the smartphones are put in more exact spots and under precise means inside a moving vehicle to access its association with the real street smoothness The application is accessible on a social stage with the goal that users will be able to provide indirect contributions towards development of smart city. Because on the basis of collected actionable data, quality of Roads will be maintained.

Key Words: Classification, Machine learning, Artificial Intelligence, Database System, Data Mining

1.INTRODUCTION

India is one of the most populated country in the world and it is a fast-growing economy which is also known to have a gigantic network of roads. The dominant means of transportation in India today are roads. They carry almost ninety percent of country's passenger and sixty-five percent of the goods. However, the conditions of roads are not so good as most of the roads are congested with poor surface quality and road maintenance is not up to the mark. Driving on the roads of India is a difficult task and potentially a life-threatening affair.

Over the past few years, the quantity of vehicles that embrace every kind of modes of transport has enhanced to incredible level.

This speedy increase within the quantity of vehicles has light-emitting diode to several issues like vast traffic jams and {also the} range of road accidents have also been enhanced. One amongst the most reason for such tie up is that the pathetic condition of roads. It's important to out an absolute answer to those ever-increasing seek

traffic issues and one main solution is to boost the quality roads.

There square measure several speed-breakers whose main aim is to manage the speed of vehicles so accidents will be avoid However, these streetbreakers have AN uneven distribution and therefore the heights of most of them don't seem to be scientifically tested.

Potholes which are formed due to heavy rainfall, movement of heavy vehicles and by some other reasons, also act as a major reason for the fatal accidents and which may lead to human casualties. There are various surveys been carried out of which one survey gives a number that is more than 1,40,000 people lost their lives due to these dangerous accidents and out of that around twenty-two hundred I.e. 1.5% fatalities were due to the bad conditions of the roads, this survey was done by the ministry of road transport and highways.

The above-mentioned problems need to be addressed, one of the cost-effective way is to allow the people to help in detect the potholes through their smartphones. The system provides a way to use the daily smartphone and the sensors within it so as to detect the potholes in order to improve the condition of roads and provide a way through which proper maintenance can take place.

2. LITERATURE SERVEY

K. Dresner et al. [2] The framework proposed a reservation-based framework for mitigating activity clog, the framework will consider this on the off chance that the autos are driven by specialists and they are thinking about the territory of crossing points as it were. In the first place, the framework has depicted a custom test system that measures the distinctive delays related with convergences while directing movement. Second, the framework determines an exact metric for assessing the nature of movement control at a crossing point. The blend of this test system and this metric, the framework demonstrate that the frameworks reservation-based framework are a few hundred times preferable at execution over that of the movement lights which are being utilized at the crossing point for the time being. Accordingly, it can easily deal with significantly heavier activity conditions than that of the movement lights. The framework demonstrates that it is the ideal answer for the issue with which individuals are managing that is deferrals at the activity lights.

A. de La Fortelle, et al. [4] Intersections have a high number of mishap rates. Crossing points have a high mischance rate since that is where the auto is not voyaging parallel as they are in typical streets so the convergence direction plays a critical part for mischances. This framework shows a structure composed which is for completely robotized autos i.e. are digital auto. It is that part where the autos can hold the street and work according to the guidelines given to it. This framework is really in view of past such papers where the reservation calculations were utilized as a part of real impact which helps this paper to actualize the fundamental things according to required.

D. Rossell, C. et al. [11] This framework speaks to the five strategies to the issue of system irregularity location. These strategies cover the greater part of the basic methods like Statistical Speculation Tests (SHT), Support Vector Machines (SVM) what's more, grouping investigation. The assessment of these strategies contains three flow level abnormalities and one bundle level assault. Through breaking down each of the given strategies a conclusion can be accumulated which identifies with the mix of aftereffects of every technique being utilized to get the most ideal outcome.

I. C. Paschalidis et al. [14] This framework considers the issue of identifying arrangement of remote sensor hubs which depend on match insightful estimations of flag quality relating to all transmitter/collector sets. The composite theory testing approach utilizes a Generalized Likelihood Test (GLT) as the choice run the show. The GLT is practically identical with the straightforward Likelihood Test (LT) that is stronger towards the framework. The (GTL) is especially appropriate and precise for development recognition. The framework has too adjusted to one predominant managed learning approach, Various Support Vector Machines (MSVMs). The (MSVMs) can be contrasted and a portion of the likelihood strategies. The development recognition is exceptionally useful for wellbeing rehabilitation.

J. Wang et al. [16] The proposed application has two techniques for movement oddity location in correspondence systems where the properties of typical activity can advance powerfully. The framework has figured it as a double composite speculation testing issue and created two strategies one is a demonstrate free and the other one is a model-based strategy. Both strategies identify inconsistencies by evaluating deviations of activity from the likelihood laws(PLs). The techniques utilized considers recognizing the groups of likelihood laws (PLs) to begin with before identifying anything. The framework utilizes advancement based approach for choosing the group of PLs from the historical backdrop of activity information. The framework does the approval of the techniques on systems with time-differing movement examples and one normal oddity identified with information ex-filtration as a portrayal.

3.PROPOSED SYSTEM

The system will have two complementary methods. The first method that uses classification algorithms like Decision trees algorithm. The second method introduces threshold criteria which capture the degree of regularity of a bump, and uses this threshold to differentiate between more "normal" bumps (non-actionable) from the "anomalous" (actionable) bumps, here anomalous is the potholes/bump that is below the threshold and is more likely to be in need of repair.

The necessary half concerning this activity method is to spot the distinction between that, the hole and that may be a train track/speed breakers. The thought concerning this method is to use the sensing element gift in a differentials. very smartphone to notice the given The measuring device sensing element is employed to notice that the bump relying upon the brink applied thereto. The system additionally uses the GPS that permits to seek out the precise location of the detected bump which can facilitate in locating bump and creating additional easy for the officers to blame to require call. The measuring device uses its 3-axis x, y, z to create certain the direction within which the automotive is traveling and also the depth of the given street bumps. This may facilitate in distinguishing the direction of the automotive so ensuring that there is no conflict between that aspects of the road the bump exists. The applying can begin operating the method it's imagined to providing the speed of the automotive is over 10 kmph.

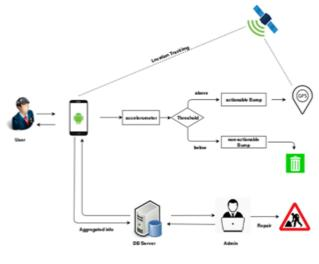


Figure-1: System Architecture

The information of significant knocks will be sent to the remote server after collection that is when more than a significant measure of knocks at that same area are being distinguished. This framework likewise gives data of the distinguished knocks to the clients which may venture to every part of the same way to stay away from the knocks or drive deliberately through that district consequently making it ok for the drivers and furthermore supplementing their vehicles. The engineering of the framework is being appeared in the figure given. This framework is should accomplish more exactness from the sensors being utilized. The vision of the framework is that the accelerometer what's more, GPS information gathered by the application can be utilized as a part of extra applications. An illustration is identifying the activity what's more, giving a backup way to go and distinguishing the street condition like ice-shrouded or wet which can be utilized to give legitimate data and furthermore helping in appropriate support of the activity. Every one of these outcomes, joined can be coordinated together to be utilized with different applications like Google maps for route reason and some such application which will build the general proficiency.

4. METHODOLOGY

This application is installed in the user's smart phone and used to obtain street bumps information. The street bumps detection has been developed in the Android platform. Once this app is initialized, it enables the location of the smart phone.

User will login to application using login credentials. By entering username and password, user will login to application. If user is new, then he/she will have to register first. By filling all given details, user will get username and password. Multiple users can login to application by registering process. After login, home page will be displayed. It contains two option. User can view bumps report by clicking on my trip. Home page is displayed. Two option will be displayed i.e. start trip and my trip. If user start new journey, he/she will select start trip. Detected bumps can be shown in user's route. When user select my trip option, inserted bumps is shown. Location of bumps is displayed. Street bumps is highlighted in red colour. It is shown in fig.1

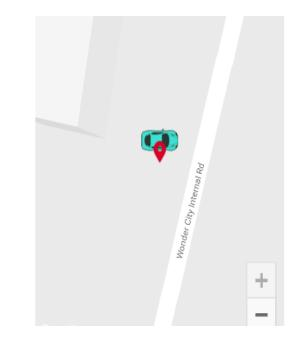


Figure-1: Map View

When user will start his/her trip, discoverable street bumps count is displayed. No. of trips and count of bumps is shown. This report is shown in fig 2(a). When user will select any trip, place and longitude and latitude of bumps is displayed as shown in fig 2(b). For example, if user click on first trip report of first trip will be displayed.

Trip No.	Total No.of bumps
0	9
1	71
2	8

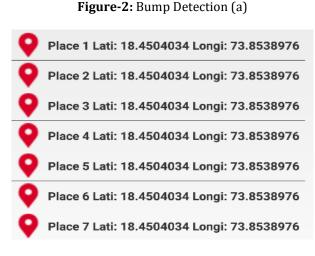


Figure-2: Bump Detection (b)

Map is shown displaying current location of user and bump. Green color shows location of user and red color shows location of bump as shown in fig 3

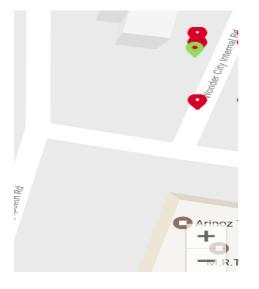


Figure-3: Results

By using Bump Detection algorithm, we try to analyse captured data to get information about bumps of vehicle. We draw conclusion from analysed data i.e. whether road is safe for journey or not and complexity of that road. This data will be stored on the server. After analysing this data, is displayed on users' phone similar to map. Also, it displays user's current location by sending route information as per his location updates. This is very effective method for analysing road condition among all above discussed algorithms. In location, user's current location is displayed.

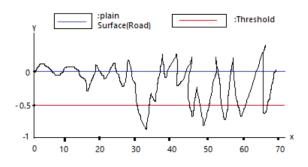


Figure-4: Result graph shows the detected (actionable) bumps




Figure-5: Expected System Accuracy

5. CONCLUSION

The system is to demonstrate how using mobile phone sensors the system can detect the roadways obstacles and thus applying effective infrastructure-free approaches for solving problems in Smart Cities. The system concentrates on the problem of detecting and classifying roadway obstacles. The main purpose of the system is to use the features available in the smart phone which is a daily commute of people. The idea of contributing to the smart city mission socially will make people contribute more for the development of their future as a whole. This proposed system can be used as a social platform so as to involve people directly/indirectly. This system can be used globally and integrated with other application for increase in the overall efficiency.

ACKNOWLEDGEMENT

Special thanks to all the referees involved in the abovementioned work of survey.

REFERENCES

[1] United 865 Nations Dept. Economic Social Affairs, New York, NY,USA, (Jul. 2014). World

UrbanizationProspects.[Online].Available:http://esa.un.or g/unpd/wup/highlights/wup2014-highlights.pdf

[2] K. Dresner and P. Stone, "Multiagent traffic management: A reservationbased intersection control mechanism," in Proc. 3rd Int. Joint Conf. Auto.Agents Multiagents Syst., 2004, pp. 530–537.

[3] K. Dresner and P. Stone, "A multiagent approach to autonomous intersection management," J. Artif. Intell. Res., vol. 31, pp. 591–656, Mar. 2008.

[4] A. de La Fortelle, "Analysis of reservation algorithms for cooperativeplanning at intersections," in Proc. 13th Int. IEEE Conf. Intell. Transp.Syst., Sep. 2010, pp. 445–449.

[5] S. Huang, A. W. Sadek, and Y. Zhao, "Assessing the mobility and environmental benefits of reservation-based intelligent intersections using anintegrated simulator," IEEE Trans. Intell. Transp. Syst., vol. 13, no. 3,pp. 1201–1214, Sep. 2012.



p-ISSN: 2395-0072

[6] K. Zhang, A. de La Fortelle, D. Zhang, and X. Wu, "Analysis and modeled design of one state-driven autonomous passing-through algorithm for driverless vehicles at intersections," in Proc. IEEE 16th Int. Conf. Comput.Sci. Eng., Dec. 2013, pp. 751-757.

[7] Y. J. Zhang, A. A. Malikopoulos, and C. G. Cassandras, "Optimal controland coordination of connected and automated vehicles at urban trafficintersections," in Proc. Amer. Control Conf., 2016. [Online]. Available:arXiv: 1362458

[8] Y. Geng and C. G. Cassandras, "New 'smart parking' system based onresource allocation and reservations,' IEEE Trans. Intell. Transp. Syst., vol. 14, no. 3, pp. 1129-1139, Sep. 2013.

[9] Y. Geng and C. G. Cassandras, "Multi-intersection traffic light controlwith blocking," J. Discrete Event Dyn. Syst., 1 - 2.vol. 25. nos. 7_ pp. 30,Jun.2015.cbslocal.com/2014/04/09/894massachusetts

-to-set-aside-40-million-to-x-potholes/

[10] Abdelsalam (Sumi) Helal, Steven Edwin Moore, Balaji Ramachandran, "Drishti: An Integrated Navigation System for Visually Impaired and Disabled", University of Florida, Gainesville, FL-32611.

[11] J. Wang, D. Rossell, C. G. Cassandras, and I. C. Paschalidis, "Network anomaly detection: A survey and comparative analysis of stochasticand deterministic methods," in Proc. IEEE 52nd Annu. Conf. DecisionControl (CDC), Dec. 2013, pp. 182-187.

[12] W. Dai, T. S. Brisimi, W. G. Adams, T. Mela, V. andI. C. Paschalidis, "Prediction of Saligrama, hospitalization due to heart diseases by supervised learning methods," Int. J. Med. Inform., vol. 83,no. 3, pp.189-197,2014.[Online].

Available:http://dx.doi.org/10.1016/j.ijmedinf.2014.10.00 2

[13] T. Hastie, R. Tibshirani, and J. Friedman, The Elements of StatisticalLearning: Data Mining, Inference, and Prediction, 2nd ed. New York, NY, USA: Springer, 2009.

[14] I. C. Paschalidis, W. Dai, and D. Guo, "Formation detection with wireless sensor networks," ACM Trans. Sensor Netw., vol. 10, no. 4, 2014, Art. ID 55.

[15] I. C. Paschalidis and G. Smaragdakis, "Spatio-temporal network anomalydetection by assessing deviations of empirical measures," IEEE/ACMTrans. Netw., vol. 17, no. 3, pp. 685-697, Jun. 2009.

[16] J. Wang and I. C. Paschalidis, "Statistical traffic anomaly detection in time-varying communication networks,"IEEETrans.ControlNetw. Syst., vol. 2, no. 2, pp. 100–111, Jun. 2015.

[17] T. S. Brisimi, S. Ariafar, Y. Zhang, C. G. Cassandras, and I. C. Paschalidis,"Sensing and classifying roadway obstacles: The street bump anomalydetection and decision support system.