

INTERNET OF THINGS FOR GREEN HOUSE GAS DETECTION SYSTEM

Kiran Patil V¹, Kiran B.N², Rampur Srinath³

¹PG student, The National Institute of Engineering College, Mysuru, India ²Assistant Professor, Dept. Of ISE, The National Institute of Engineering College, Mysuru, India ³Associate Professor, Dept. Of ISE, The National Institute of Engineering College, Mysuru, India

Abstract - In the recent year's rapid development has been done in many fields, such as BIG data, Cloud computing, IOT and in the field of Electronics helps the Engineers to develop wireless sensor network with low power consumption for shorter distances and even to store the large sensor data. IOT (internet of things) helps people to represent the sensor data with internet having specific IP address feeding that data to the open source cloud, there are many open source cloud available in market now a day's enables real time analysis of sensor data. Wireless sensor network (WSN) consists of spatially arranged sensor nodes which posse's minimum capability of computation, processing and wireless transmission. These sensor nodes sense the real time data of environment which we live in and transmit the sensed data to the base station or Receiver node. This proposed paper mainly aims at transmitting the collected sensor data to the receiver node wirelessly (point to point communication), parallely sends the data to the ThingSpeak IOT cloud f or graphical representation on the other side receiver node receive the data from transmitter node and finally sends the sms to the required user. The overall system consists of two main part i.e. transmitter node and receiver node. Xbee is used for wireless communication with the base station, Ethernet shield to feed the data into the IOT cloud i.e. ThingSpeak. GPS (global positioning system) is added in to the transmitter sensor node in order to locate the location of transmitter node.GSM (global system for mobile communication) shield to send the received data to authorized person

Key Words wireless sensor network, GSM, GPS, Ethernet shield, XBEE wireless communication and ThingSpeak.

1. INTRODUCTION

Now a day the environmental parameters rapidly changed, it becomes the root causes for floods, global warming and melting of glycerines so there is a need to develop suitable method for monitoring and control for the environment with better performance. One such majorly contributing for environmental parameters change is green house gas effect, it can be understood in this way "the solar radiation emitted from the sun it is absorbed by earth & some radiations are reflected back from earth, these radiation are trapped by Green house gasses and keep the atmosphere warm, the major reason for the generation of green house gasses is burning of fuels, improper agricultural activity etc. Some of

the green houses gasses are as follows carbon dioxide, carbon monoxide, methane and nitrous oxide.

IOT is a network of physical object it may vehicles, plants, industries embedded with electronic sensor which helps to exchange the data and more on it integrate physical object with existing network infrastructure so controlling can be done in any part of the world [8].

The current IP version used is IPV4 (internet protocol) can handle around 4billions of address but the next generation completely wants connect everything on internet push to the usage of IPv6 so it can handle large data. With transport protocol MQTT etc.



Figure 1.1: Simple representation of IOT [8]

Advancement in the electronics field leads to the development of low power and highly efficient sensor nodes used to measures the environmental changes [2-4]. Any wireless sensor nodes consists of microcontroller unit, sensors and wireless communication unit, the sensor data can be send to the based station in particular time interval or event driven[3].

There are various literatures have been studied to know the different application for environmental monitoring, for example the WSN were used to monitor the forest temperature and rainfall [5]. In [1] wsn were designed to measure the green house gasses by developing their own



website for real time analysis. In this proposed project it consists of Arduino uno microcontroller, sensors such as carbon dioxide, carbon monoxide, methane and nitrous oxide xbee and the Ethernet shield at the transmitter node, on the other hand receiver node consists of same microcontroller platform, xbee and GSM shield. Xbee is low power and lost for short distance wireless communication, Xbee enables both point and multi point communication (AT & API)[4], in this paper it is only point to point communication.

ThingSpeak is an open source IOT cloud platform & API used to store sensors data in real time and to analyze data whenever it's required using HTTP commands [7]. To feed data to ThingSpeak one must have things speak account, once account is created there is option to create channel for one channel there 8 different sensor data can be upload which gives graphical representation of sensor nodes.

II.PROPOSED SYSTEM ARCHITECTURE

Transmitter node

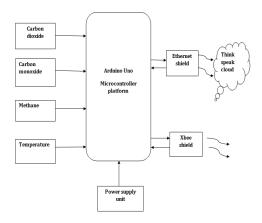

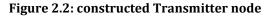


Figure 2.1: Architecture of Transmitter node





RECEIVER NODE

board and GSM (global system for mobile communication). In any network it consists of co-ordinator, router and end devices. End devices are only communicating to the router, on the other hand router communicates to each other and finally data has sent to the co-coordinator.

Receiver node consists of an Arduino uno platform, xbee

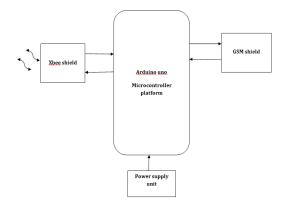


Figure 2.3: Architecture of Receiver node




Figure 2.4: constructed Receiver node

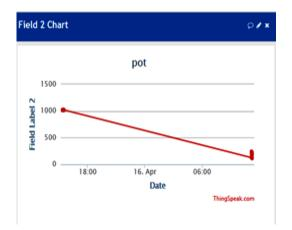
The xbee used at the receiving section configured as APIcoordinator [4]. So it receives the data from the entire router in the network and this data are processed in Arduino uno and finally make use of GSM shield to send SMS to the authorized person using AT commands.

III. RESULTS

The things speak results obtained is as shown below. It is made possible by using Ethernet shield used at the Transmitter node, the sensors values are converted into the string values and send via Ethernet shield using HTTP commands, these values are updated into the ThingSpeak in every 16 seconds interval and once the latitude and longitude is find using the GPS module feed into the channel so location picture is displayed along with the sensor values.



Figure 3.1: The WSN location



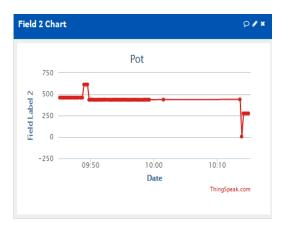


Figure 3.2: graphical analysis of various sensor values

The IOT for green house gasses detection system is constructed, sensor values read and uploaded into the things speak cloud so the user with ID and Password can access the cloud, look at the various intensity of gasses and the SMS is forwarded to the required person. The system works fine in the range 90 to 100mtr under obstacles and it works fine in the range of 150 to 250mtr in open space.

REFERENCES

1. Ashenafi Lambebo and Sasan Haghani "A Wireless Sensor Network for Environmental Monitoring of Greenhouse Gases" ASEE 2014 Zone I Conference, April 3-5, 2014, University of Bridgeport, Bridgpeort, CT, USA.

2.J. Yang and X. Li, "Design and implementation of low-power wireless sensor networks for environmental monitoring", Proc. of IEEE International Conference on Wireless Communications, Networking and Information Security, Beijing, China, June 2010, pp. 593 597.

3. N. Giannopoulos, C. Giannopoulos, A. Kameas "Design Guidelines for Building a Wireless Sensor Network for Environmental Monitoring" Proc. of 2009 Panhellenic Conference on Informatics, Corfu Greek, September 2009, pp. 148-152.

4. F. Cuomo S. Della Luna, U. Monaco, U, and T. Melodia "Routing in ZigBee: Benefits from Exploiting the IEEE 802.15.4 Association Tree", Proc. of IEEE International Conference on Communications, Glasgow, Scotland, June 2007, pp. 3271-3276.

5. ZigBee Specification, ZigBee Alliance Std. 2005 [online]. Available at http://www.zigbee.com

6. Jelicic. Vana, Razov Tomislav. Oletic, Kur. Marijan, and Bilas Vedran "MasliNET: A Wrielsess Sensor Network based Environmental Monitoring System" MIPRO, Proceedings of the 34th International Convention, Opatija, Croatia, May 2011, pp. 150-155

7. api.thingsspeak.com8. www.IOT Wikipedia.com